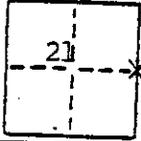


**CORNER RECORD**

COUNTY OF MADERA T. 9 S. R. 16 E. M.D.B. & MERIDIAN CA.  
 CORNER TYPE: GOVT. CORNER  MEANDER  RANCHO  CONTROL  OTHER   
 CORNER IDENTIFICATION - DATE OF VISIT Aug 16, 1990



E 1/4 Cor Sec 21 T.9S. R.16E.

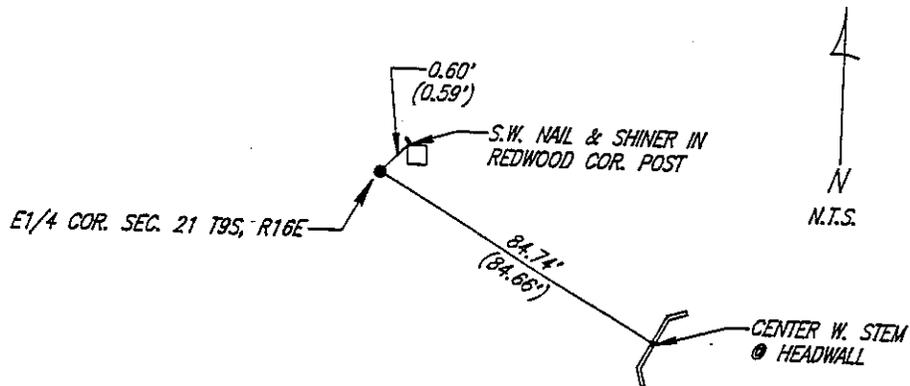
CORNER - LEFT AS FOUND  FOUND AND TAGGED  REESTABLISHED OBLITERATED CORNER  RESULT

PHYSICAL DESCRIPTION OF CORNER FOUND; EVIDENCE AND METHOD USED TO IDENTIFY OR REESTABLISH  
 Fd 3/4" I.P. LS 3733 (4" x6" dn 55' per record of survey. Did not search for.) Identified by prior corner record filed Madera County and record of survey filed in Vol 17 pages 37-40 Madera County Record.

PHYSICAL DESCRIPTION OF MONUMENTS RESULT OR PERPETUATED

CALIFORNIA COORDINATE SYSTEM ORDER: FIRST  SECOND  THIRD   
 STATIONS USED: NGS (USC & GSI)  STATE  COUNTY  OTHER  STATION \_\_\_\_\_ STATION \_\_\_\_\_  
 ZONE \_\_\_\_\_ ELEVATION \_\_\_\_\_ NORTHINGS (N) \_\_\_\_\_ EASTINGS (E) \_\_\_\_\_


SKETCH: (Include reference tie or witness points, remarks and topo of area)



DISTANCES MEASURED WITH TOPCON  
 ( ) RECORD CORNER RECORDED OCT. 7, 1975

**BEDESEN-CARDOZA-ANDREWS, INC.**  
 Civil Engineering-Land Surveying  
 777 W. 22nd St., P.O. Box 381  
 Merced, California 95341  
 (209) 722-8044

THIS CORNER RECORD WAS PREPARED BY \_\_\_\_\_ UNDER MY  
 DIRECTION IN CONFORMANCE WITH THE LAND SURVEYORS ACT  
 ON 4-22-91 L.S. 3733  
 SIGNED: \_\_\_\_\_  
 L.S. or R.C.E. No. 3733



EXP. 6-30-92

COUNTY SURVEYOR'S CERTIFICATE  
 THE CORNER RECORD WAS RECEIVED 5-22 1991  
 AND EXAMINED AND FILED 5-23 1991  
 BY: Robert Stinson  
 TITLE: Co. Eng.

DOCUMENT No. \_\_\_\_\_  
 STATEMENT ON BACK OF SHEET

YES  NO